Unit 4 My Place In the World

a ka fi

Look and check.

These children are in
North America.
South America.
Asia.
Australia.

Old Delhi, India

1.41410

lagaga

JEUBER MITT

VOCABULARY 1

a park



2 Listen and say. TR: 4.2

Some people live in big towns. Other people live in small villages. In both, there are interesting places to go. Are there places like these where you live? a hospital for the second seco











3

You can see paintings here.

Shinjuku Gyoen Park, Tokyo, Japan





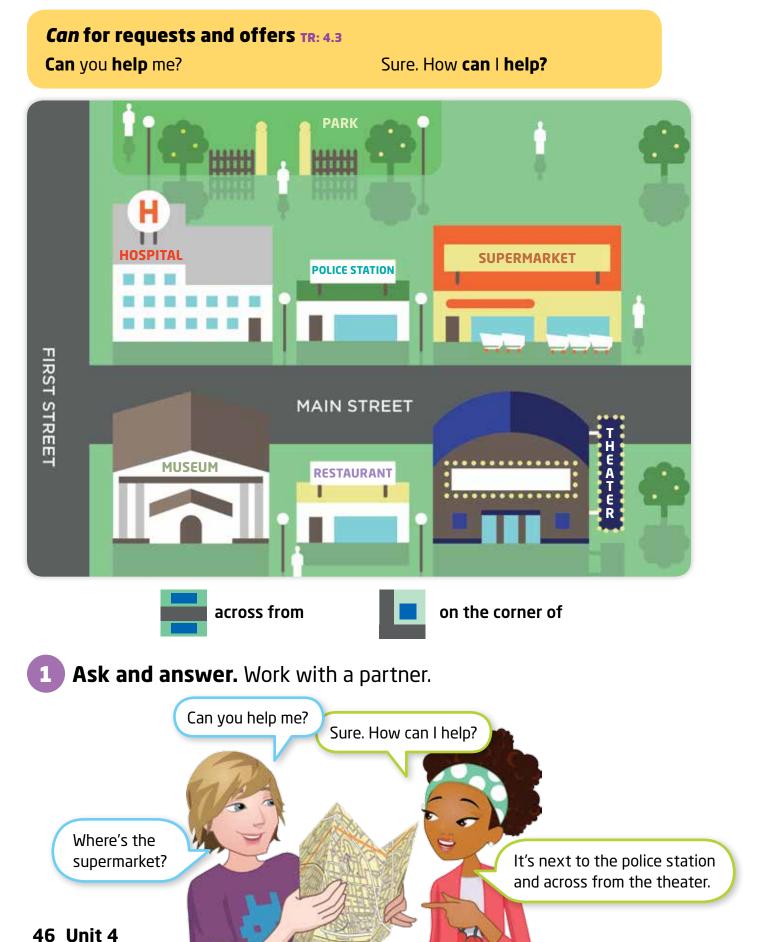


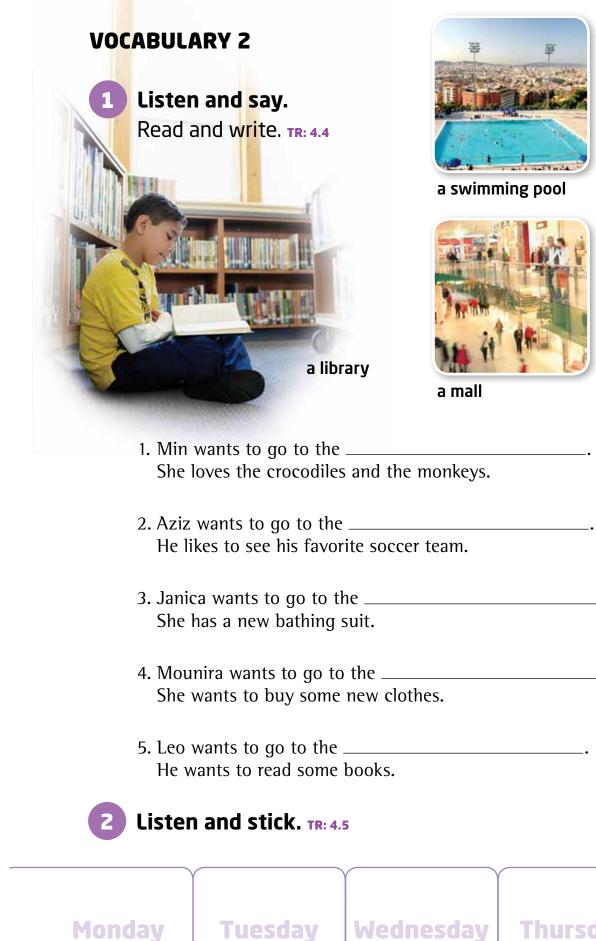
Describe and guess. Use these words. Work with a partner.

breada doctorfoodmoviespaintingsa police officera toy car

lt's a museum!

GRAMMAR 1







a swimming pool



a zoo



.

a mall



a stadium

Wednesday Thursday Friday 47

GRAMMAR 2

Giving directions TR: 4.6

How can I get to the library?

Go straight ↑. Turn left ← on Third Avenue. Turn right → at the supermarket.

Look at the map below. Follow and write.

- 1. How can l get to the _____? Turn left on Summer Street. Go straight. Turn right on Spring Street. It's next to the mall.
- 2. How _____? Go straight on Green Street. Turn left on Middle Street. It's on the corner of Middle Street and Second Avenue.
- 3. How _____? Go straight on Green Street. Turn right on Middle Street. Turn left on Black Street. It's next to the swimming pool.
- 4. How _____? Turn left on Summer Street. Turn right on Second Avenue. Go straight on Sunny Street. It's next to the bookstore.

Play a game. Cut out the cards in the back of the book. Play with a partner. Ask for directions. Take turns.



1 Listen. Read and sing. TR: 4.7 A Great New Town

SONG

l'm new in town. I think I'm lost. Can you help me find my way? I'm new in town. Can you help me with my busy day?



THE SOUNDS OF ENGLISH TR: 4.8

museum

Listen and say.

1. m<mark>u</mark>seum

music

2. Jan<mark>u</mark>ary

3. b<mark>eau</mark>tiful

men<mark>u</mark>

community

READING

Listen and read. TR: 4.9

Eye in the Sky

Satellites are machines in space that circle Earth. They help us talk to people on the other side of the planet. They can also study the planet's weather.

This satellite is called GeoEye 1. It's the same size as a big car. It takes photos of our planet. These photos can show continents and oceans. They can show streets and houses, too!


Talk about your town. You can use a photo or map. Work with a partner.

This is part of Asia, the biggest continent. Now we can see the countries clearly. Here we can see South Korea.

Now we can see one town. This is Pohang in South Korea. Look! Can you see two stadiums?



A satellite can see an open umbrella from space!



VALUE Explore

Explore your town.

Think. Pair. Share.

How can you explore your town?

It's fun to find new things in your town.

Shanghai, China

ARCHER MIRAN STOR

51